Assessment ID: 01dna.19162 ib.1296984

Directions: Read the passage below and answer the question(s) that follow.

Map of the USA Use the map to answer the following questions.



- Which of the following directions would best describe someone traveling from Michigan's Upper Peninsula to the Mississippi River?
- A. north
- B. south
- C. east
- D. west

Master ID: 2814871 Revision:

В Correct:

Standards: SOC.4.4 - G1.0.2 RESA Collaborative: MC3 Social Studies Unit 2 Assessmen (Teacher Edition) Assessment ID::01dna.19162 ib.1296984

Directions: Answer the following question(s) relating to the passage titled "Map of the USA".

2 Which of the following directions would best describe someone traveling from Michigan to Alaska?

- A. southeast
- B. southwest
- C. northeast
- D. northwest

Master ID:

2814873 Revision:

1

Correct:

В

Standards:

SOC.4.4 - G1.0.2

3 Susan is planning to travel from Detroit, Michigan to Washington D.C. Which best describes the route she will travel?

- A. southeast
- B. southwest
- C. northeast
- D. northwest

Master ID:

2814875 Revision:

1

Correct:

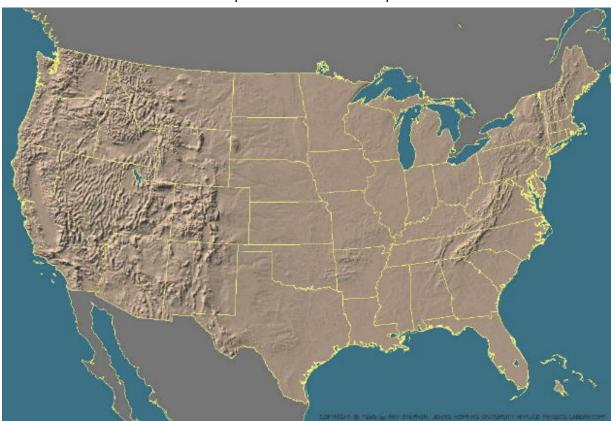
Α

Standards:

Assessment ID::01dna.19162 ib.1296984

Directions: Read the passage below and answer the question(s) that follow.

Special Purpose Map Use the map below to answer the questions that follow.



- Which landform is located in the northeast region of the map?
- A. Atlantic Coastal Plain
- В. Appalachian Mountains
- C. **Rocky Mountains**
- Mississippi River System

Master ID: 2814887 Revision: 2

Correct:

Standards:

Student Name:		
(Teacher Edition)	Assessment ID: 01dna 19162	ib 1296984

RESA Collaborative: MC3 Social Studies Unit 2 Assessmen (Teacher Edition) Assessment ID::01dna.19162 ib.1296

Directions: Answer the following question(s) relating to the passage titled "Special Purpose Map".

5 Why would a fourth grade student use this type of map?

- A. to locate the major river systems in the United States
- B. to compare the population of large cities in the United States
- C. to find annual precipitation levels of different regions in the United States
- D. to identify highly elevated areas in the United States

Master ID: 2814884 Revision: 1

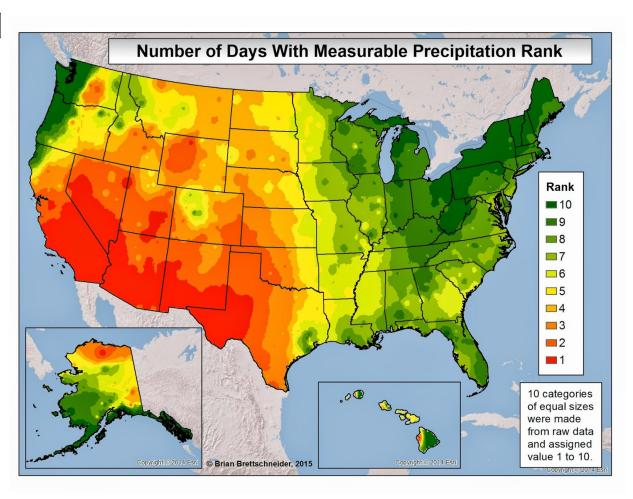
Correct: D

Standards:

Assessment ID::01dna.19162 ib.1296984

Directions: Answer the following question(s).

6



According to the map above, which of the following cities has the least amount of precipitation?

- A. Seattle
- B. Chicago
- C. Phoenix
- D. Miami

Master ID: 2814889 Revision: 1

Correct: C

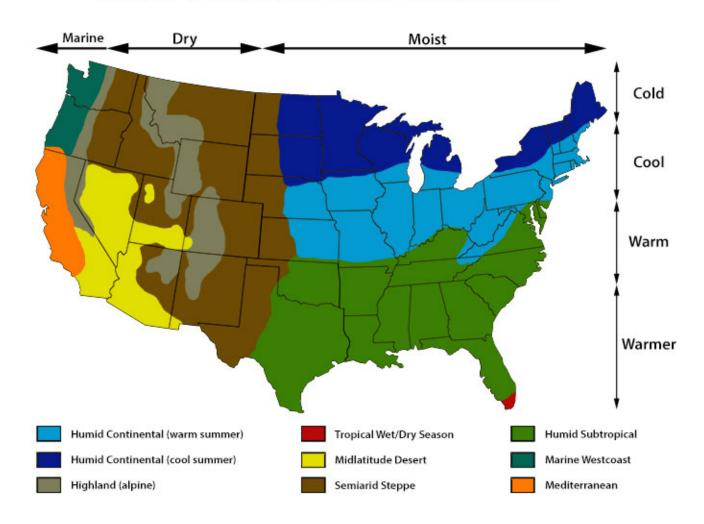
Standards:

Directions: Read the passage below and answer the question(s) that follow.

Climate Regions of the United States

Use the map below and your own geographic knowledge to answer the questions that follow.

Climate Zones of the Continental United States



- 7 Which of the following states might a person choose to live in if they wanted a cool and dry environment?
- A. Montana
- B. Maine
- C. Florida
- D. Texas

Master ID: 2814906 Revision: 1

Correct: A

Standards:

Student Name: _		
(TD 1 TD 11.1)	A ID 1011 10170	11 100 (00 4

RESA Collaborative: MC3 Social Studies Unit 2 Assessmeı (Teacher Edition) Assessment ID::01dna.19162 ib.1296984

Directions: Answer the following question(s) relating to the passage titled "Climate Regions of the United States".

- Chamique's family is moving from Michigan to Texas. Which of the following items will they **least** likely need in their new location?
- A. bicycles and shoes
- B. sunglasses and shorts
- C. sweaters and umbrellas
- D. bathing suits and fans

Master ID: 2814904 Revision:	1
------------------------------	---

Correct: C

Standards:

Assessment ID: 01dna.19162 ib.1296984

Directions: Read the passage below and answer the question(s) that follow.

The map below captures satellite images of the United States, without Alaska and Hawaii, at night.

Use the map and what you know about geography to answer the questions that follow.



- What do the areas of light on the satellite image represent?
- large cities
- B. reflections of the moon
- snow patches
- D. car lights

Master ID: 2814879 Revision:

Correct:

Standards:

RESA Collaborative: MC3 Social Studies Unit 2 Assessmen (Teacher Edition) Assessment ID::01dna.19162 ib.1296984

Directions: Answer the following question(s) relating to the passage titled "The map below captures satellite images of the United States, without Alaska and Hawaii, at night.".

- 10 Why is the northeast more densely populated than much of the rest of the country?
- A. This region produces most of the food for the country.
- B. This region's tropical climate makes it an excellent place for low-cost housing.
- C. This region's coastline provides a port of entry for people, raw materials and finished products.
- D. This region's vast plains and prairies make it a valuable agricultural location.

Master ID: 2814880 Revision: 1

Correct: C

Standards:

SOC.4.4 - G1.0.5

- 11 The lights in the southeastern port of Michigan represents which city?
- A. Lansing
- B. Sault Ste. Marie
- C. Detroit
- D. Grand Rapids

Master ID: 2814882 Revision: 1

Correct: C

Standards:

SOC.4.4 - G1.0.4

- Based on the pattern of lights on the image, which of the following could you reasonably conclude about where most people live?
- A. among the mountains
- B. near large bodies of water
- C. on the plains
- D. in deserts

Master ID: 2814883 Revision: 1

Correct: B

Standards:

RESA	Collaborative: MC	C3 Social Studies Unit 2 Assessmer	Student Name: (Teacher Edition)	Assessment ID::01dna.19162	ib.1296984
		ne following question(s).	(
		<u> </u>			
13	Which question v	vould a geographer ask?			
A.	Are the rules fair	?			
В.	How is it like oth	er places?			
C.	How much does	it cost?			
D.	Who was there f	irst?			
Mas	ter ID:	2090474 Revision: 1			
Con		В			
Stan	dards: SOC.4.4 - G1.0	.1			
14	Which term best	describes the natural environmer	t of the Great Plai	ns?	
A.	desert				
B.	tundra				
C.	forest				
D.	grassland				
Mas	ter ID:	2814897 Revision: 1			
Con		D			
Stan	dards: SOC.4.4 - G2.0	.1			
15	Why can some p	roducts be grown in California, bu	it not in Michigan?		
A.	A. California's soil is fertile and Michigan's soil is not fertile.				
В.	California is nea	r the ocean and Michigan is not r	ear the ocean.		
C.	C. California's growing season is longer than Michigan's growing season.				
D.	D. California only has flat land and Michigan's land is hilly.				

2091875 Revision: Master ID: 1 \mathbf{C} Correct: Standards: SOC.4.4 - G1.0.4

RESA Collaborative: MC3 Social Studies Unit 2 Assessmer (Teacher Edition) Assessment ID::/01dna.19162 ib.1296984

Directions: Answer the following question(s).

Arizona is known for its large deserts. Michigan is known for which of the following features?

- A. Grasslands
- B. Great Lakes
- C. Great Plains
- D. Mountains

Master ID: 2814895 Revision: 1

Correct: B

Standards:

SOC.4.4 - G2.0.1

Which characteristic would be used to identify the region called the **Corn Belt**?

- A. economic activity
- B. population
- C. transportation networks
- D. political organization

Master ID: 2814896 Revision: 1

Correct: A

Standards:

Directions: Read the passage below and answer the question(s) that follow.

United States Regions Use the map below to answer the questions that follow.



Describe one characteristic that geographers could have used to divide the United States into these regions. Support your answer by identifying a region from the map and explaining how it is different from the other regions.

Write your answer in the space below.

Master ID: 2814909 Revision: 1

Rubric: 2 Point(s)

- 2 The student correctly identifies a characteristic of a US region and provides an appropriate explanation why this area is different from other areas.
- 1 The student correctly identifies a characteristic of a US region but does not provide an appropriate explanation why this area is different from other areas.
- The student does not correctly identify a characteristic of a region or an explanation.

Standards:

	Student Name:		
RESA Collaborative: MC3 Social Studies Unit 2 Assessmen	(Teacher Edition)	Assessment ID::01dna.19162	ib.1296984

Directions: Answer the following question(s) relating to the passage titled "United States Regions".

19	Michigan is located in the midwest region. Name two characteristics that Michigan has in common with the
	other states that are located in this region. Support your answer with details.

Write your answer in the space below.

Master ID: 2814908 Revision: 1

Rubric: 2 Point(s)

- 2 The student provides two appropriate characteristics of states in the midwest and provides adequate detail in the response.
- 1 The student provides one appropriate characteristic of states in the midwest and provides adequate detail in the response.
- 0 The student does not provide appropriate characteristics of the midwest region.

Standards: